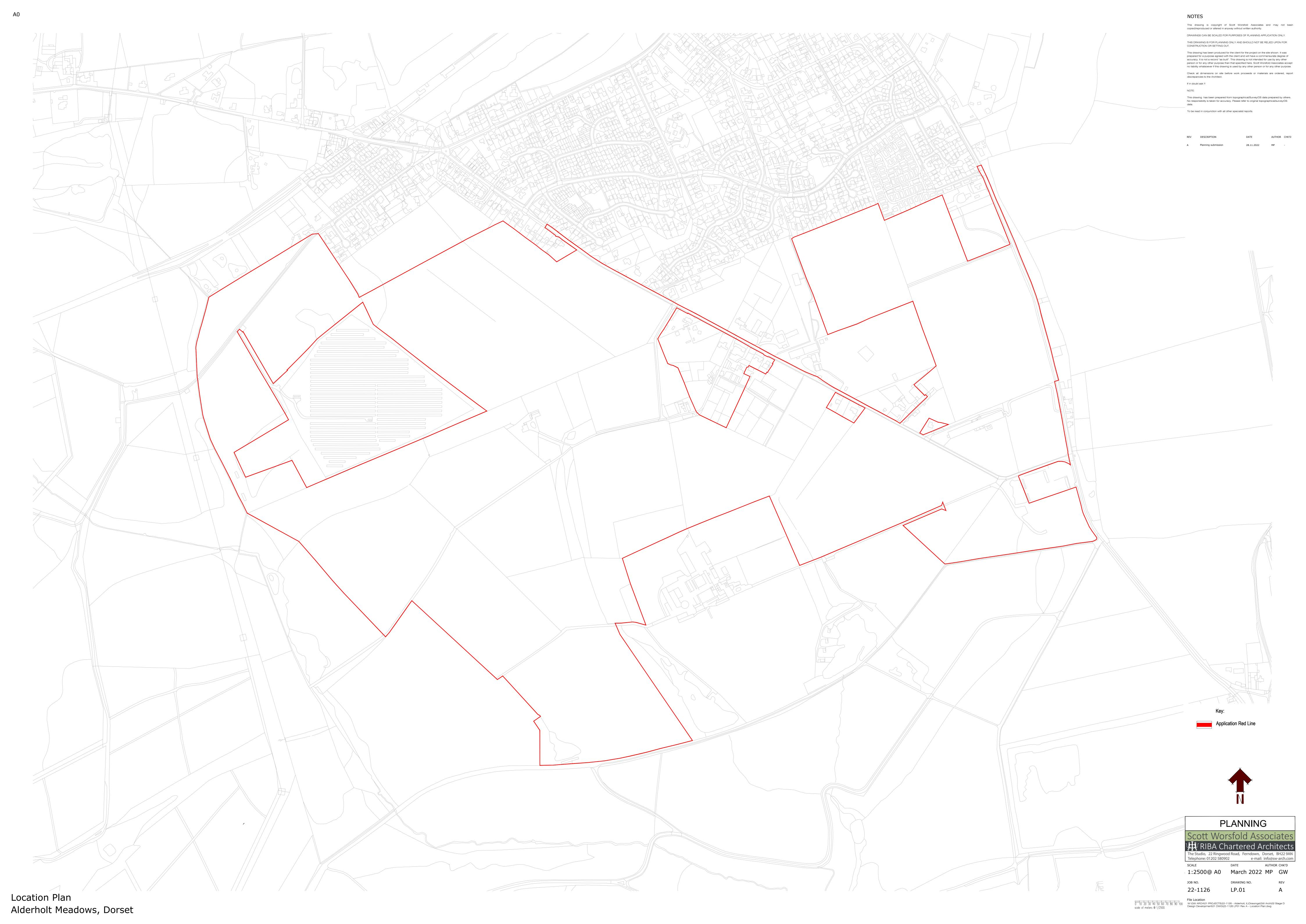
Alderholt ES Volume 2 Figures A.

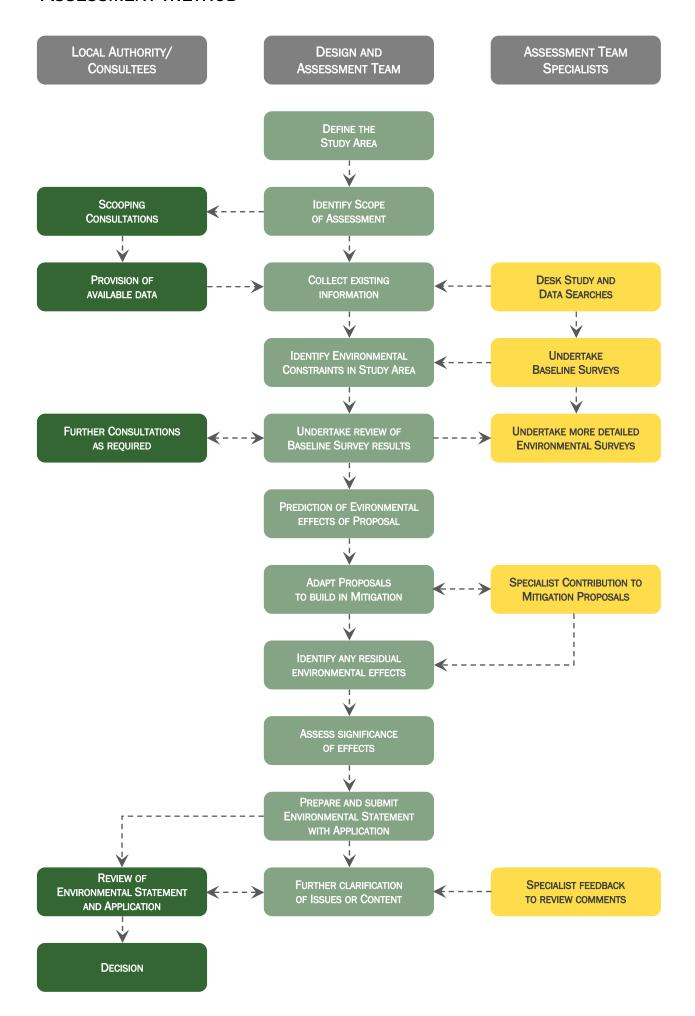


ENVIRONMENTAL STATEMENT – ALDERHOLT MEADOWS, FORDINGBRIDGE VOLUME 2 – ES FIGURES

Figure 1.1	Site Location
Figure 2.1	EIA Process
Figure 5.1	Land Use Parameter Plan
Figure 5.2	Access and Movement Parameter Plan
Figure 5.3	Density Parameter Plan
Figure 5.4	Green Infrastructure Parameter Plan
Figure 5.5	Indicative Masterplan
Figure 6.1	Early 2018 Concept Plan
Figure 6.2	Late 2018 Concept Plan
Figure 9.1	Site Local Designations
Figure 9.2	Habitats
Figure 9.3	Key Species Summary
Figure 9.4	Ecological Enhancements
Figure 9.5	SANG Features
Figure 11.1	Existing Watercourse
Figure 11.2	Surface Water Flow Paths
Figure 11.3	Flood Zones
Figure 11.4	Surface Water Flood Risk
Figure 11.5	Catchment Areas
Figure 11.6	Site Wide Drainage Strategy
Figure 14.1	Construction Phase Assessment
Figure 14.2	Receptor Locations



ASSESSMENT METHOD



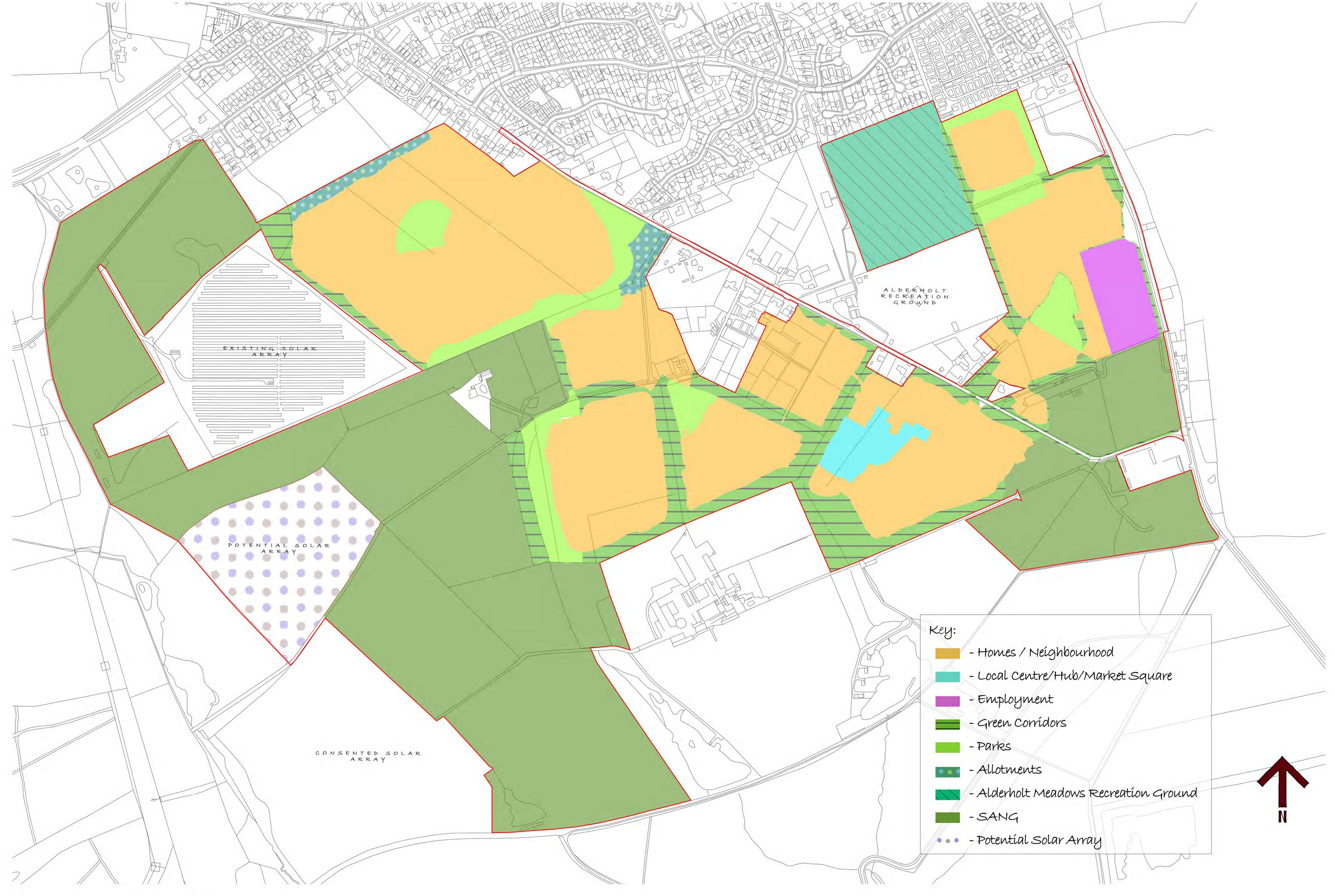


Figure 5.1 - Land Use Parameter Plan

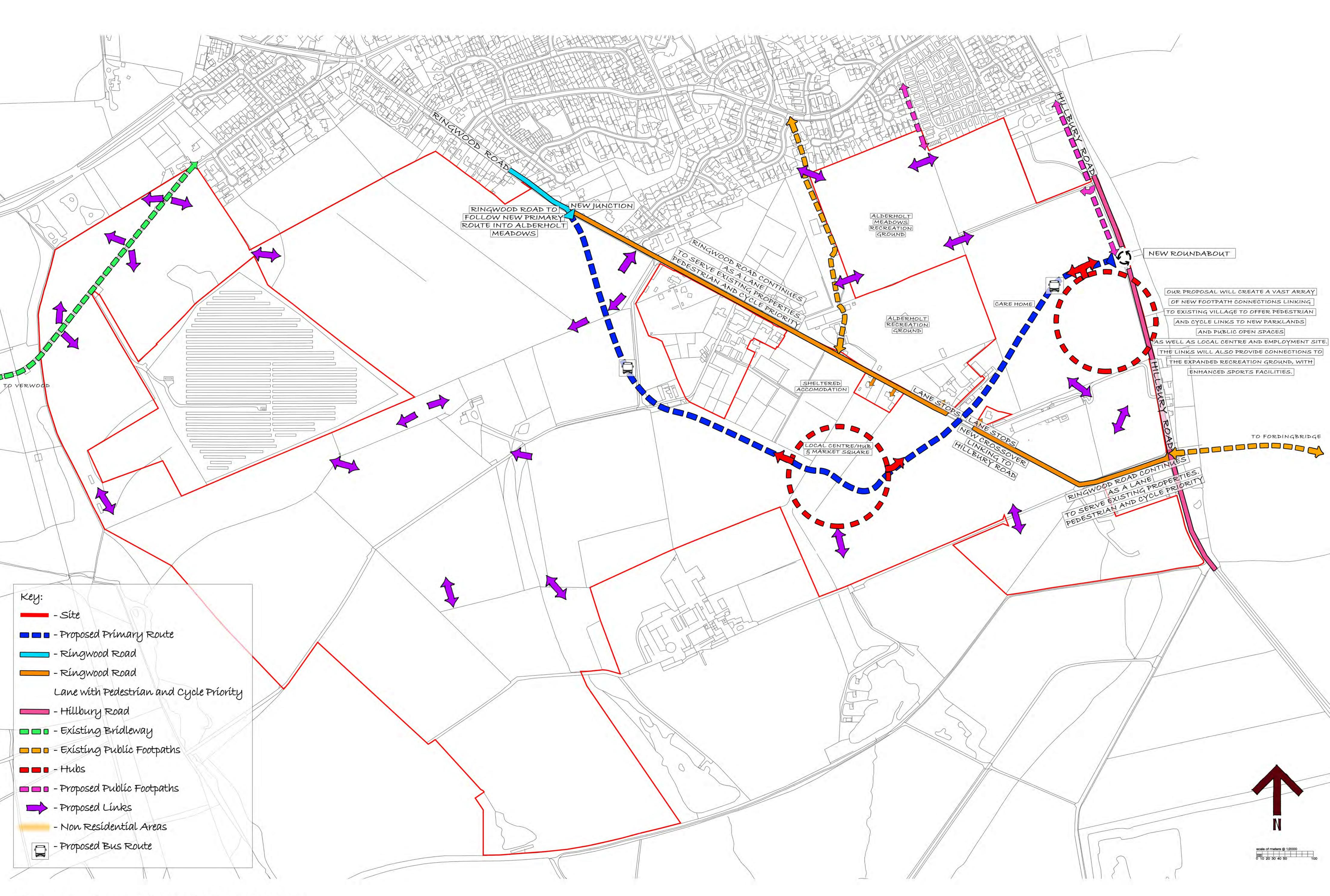


Figure 5.2 - Access and Movement Parameter Plan

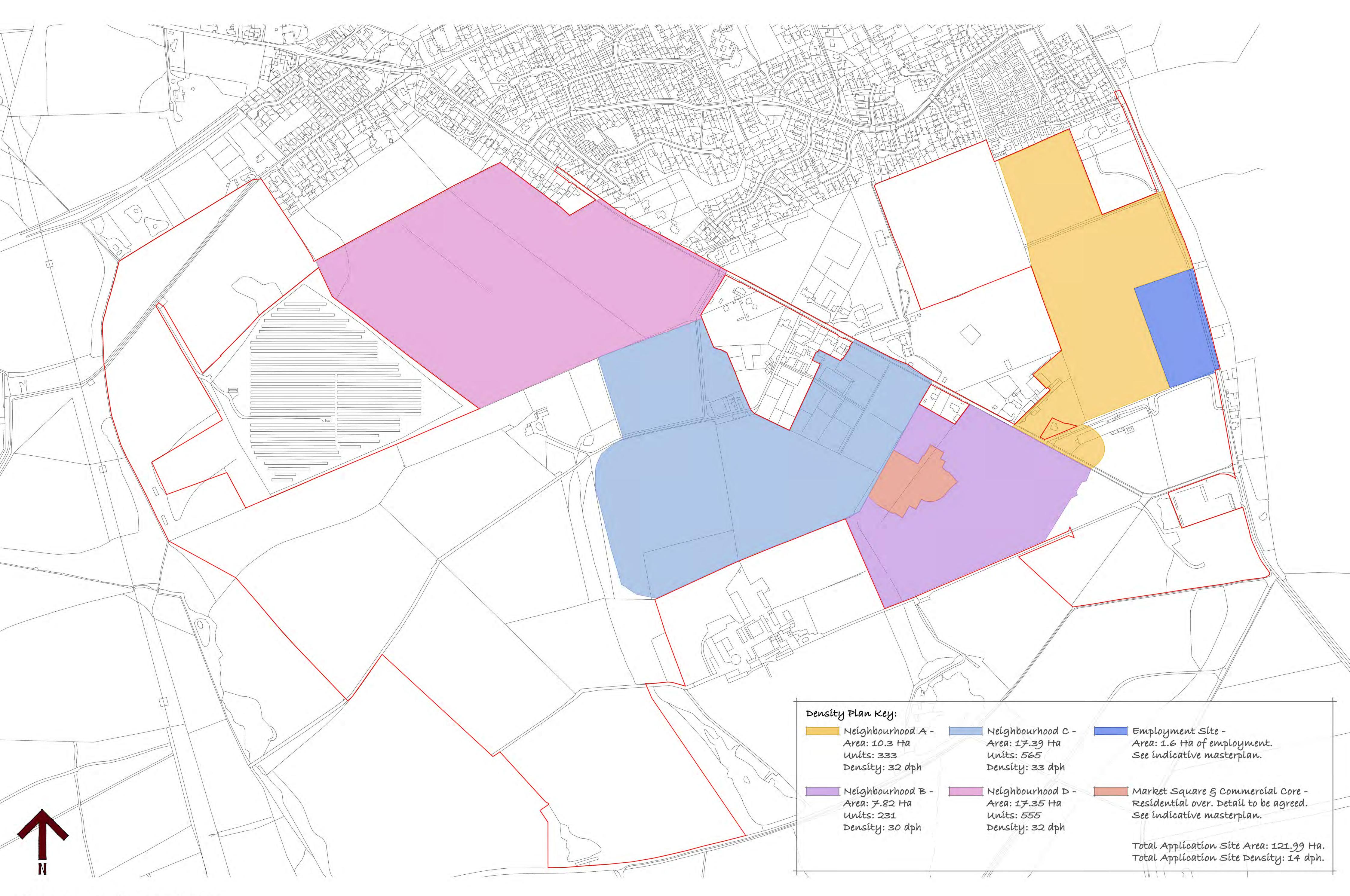
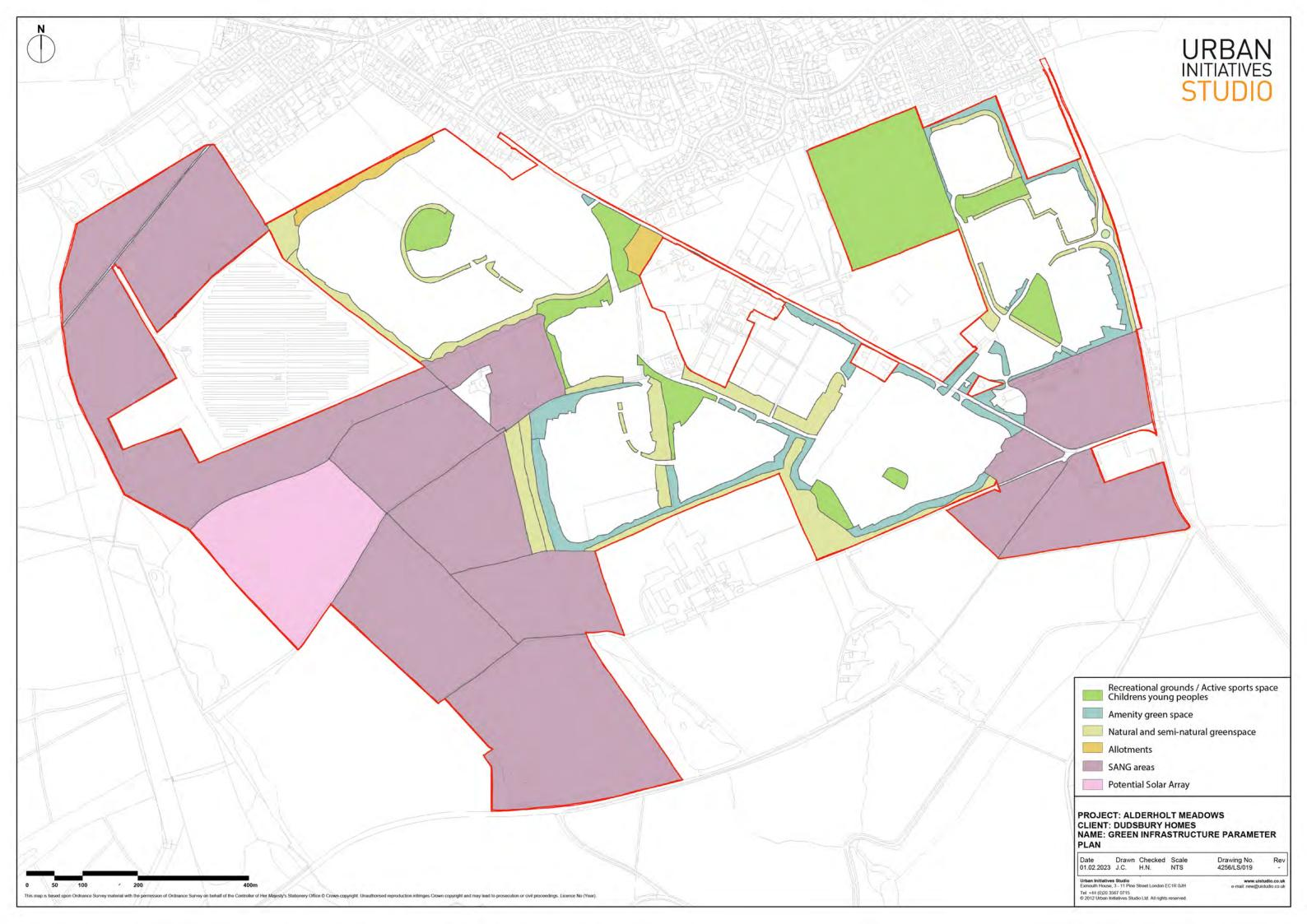


Figure 5.3 - Density Parameter Plan





Alderholt Meadows, Dorset

MP.01

P7

Overall development strategy (phase 1)

